



# FIRST FIVE YEAR PLAN

## Multimodal

#### FY 2013/2014 through FY 2017/2018 Capacity Projects on the Strategic Intermodal System State of Florida Department of Transportation





#### **District 4 SIS Interstate Plan**



MAP ID	FACILITY	DESCRIPTION	2014	2015	2016	2017	2018	TOTAL DISTRICT MANAGED	TOTAL STATE MANAGED	LOCAL FUNDS	PD&E	PE	CON
4208094	I-595/P3/UTILITIES FROM I-75 TO WEST OF I-95	Add 2 Reversible Use Lanes	\$31	\$0	\$0	\$0	\$0	\$31	\$0				•
4111892	I-595/SR-862 E/W CENTRAL BROW TRANSIT TRANSIT ANALYSIS	Project Development & Environme	\$2	\$0	\$0	\$0	\$0	\$2	\$0		•		
	I-595/SR-862 FROM E OF I-75 TO W OF I-95	Preliminary Engineering	\$3,404	\$325	\$125	\$125	\$125	\$479	\$3,625			•	•
	I-595/SR-862/ P3 FROM E. OF I-75 TO W. OF I-95	Add 3 Reversible Use Lanes	\$179,814	\$148,882	\$175,036	\$204,934	\$301,780	\$155,522	\$854,923				•
4208092	I-595/SR-862/P3 FROM E. OF I-75 TO W. OF I-95	Preliminary Engineering	\$3	\$3	\$0	\$0	\$0	\$5	\$0			•	
4208095	I-595/SR-862/P3/CEI FROM I-75 TO W. OF I-95	Add 2 Reversible Use Lanes	\$625	\$0	\$0	\$0	\$0	\$0	\$625				•
4218542	I-595/SR862/P3/R/W FROM I-75 TO W. OF I-95	Right Of Way	\$1,125	\$0	\$0	\$0	\$0	\$62	\$1,063			•	•
4327091	I-75/SR-93 AT GRIFFIN RD.	Modify Interchange	\$1,202	\$0	\$0	\$0	\$0	\$1,202	\$0			•	
4327101	I-75/SR-93 AT GRIFFIN RD.	Modify Interchange	\$30	\$0	\$0	\$0	\$0	\$30	\$0			•	
4327111	I-75/SR-93 AT SHERIDAN ST.	Modify Interchange	\$0	\$3,050	\$0	\$0	\$62,667	\$65,717	\$0			•	•
4093552	I-95/SR-9 FROM BROWARD CO LINE TO S. OF GLADES ROAD	Ultimate Plan	\$0	\$975	\$0	\$0	\$0	\$75	\$900			•	
4093553	I-95/SR-9 FROM NORTH OF YAMATO ROAD TO LINTON BLVD	Ultimate Plan	\$27	\$35,875	\$0	\$0	\$0	\$35,902	\$0			•	•
4093591	I-95/SR-9 FROM OAKLAND PARK BLVD TO PALM BCH C/L	Project Development & Environme	\$1	\$0	\$0	\$0	\$0	\$0	\$1		•		
4093592	I-95/SR-9 FROM N OF OAKLANDPARK BL TO S. OF ATLANTIC BLVD	Ultimate Plan	\$0	\$1,858	\$0	\$0	\$0	\$0	\$1,858			•	
4093593	I-95/SR-9 FROM S. OF ATLANTIC BLVD TO S. OF SAMPLE ROAD	Ultimate Plan	\$5	\$1,610	\$0	\$0	\$0	\$115	\$1,500			•	
4093594	I-95/SR-9 FROM S. OF SAMPLE ROAD TO PALM BCH CO/LINE	Ultimate Plan	\$0	\$1,220	\$0	\$0	\$0	\$0	\$1,220			•	
4127332	I-95/SR-9 @ 10TH AVENUE NORTH (INTERIM INTERCHANGE)	Modify Interchange	\$6,494	\$0	\$0	\$0	\$0	\$6,494	\$0			•	•
	I-95/SR-9 @ OSLO ROAD INTERCHANGE	New Interchange	\$3	\$3,400	\$0	\$0	\$0	\$3	\$3,400		•	•	
	I-95/SR-9 FROM SR-60/OSCEOLA BLVD TO N. OF CR-512	Add 2 Lanes to build 6 Lanes	\$887	\$0	\$0	\$0	\$0	\$0	\$887			•	
4130501	I-95/SR-9 FROM N. OF CR-512 TO BREVARD CO/LINE	Add 2 Lanes to build 6 Lanes	\$172	\$0	\$0	\$0	\$0	\$0	\$172			•	
	I-95/SR-9 @ HYPOLUXO ROAD (INTERIM INTERCHANGE)	Modify Interchange	\$4,618	\$0	\$0	\$0	\$0	\$4,618	\$0			•	•
	I-95/SR-9 FROM S OF HIGH MEADOW AVE TO NORTH OF BECKER ROAD	Project Development & Environme	\$3	\$6,850	\$0	\$0	\$0	\$3	\$6,850		•	•	
	I-95/SR-9 FROM N OF BECKER ROAD TO S OF SR-70	Project Development & Environme	\$3	\$0	\$0	\$0	\$0	\$3	\$0		•		
	I-95/SR-9 FROM N. OF GLADES C/O RD TO S. OF SR-70	Project Development & Environme	\$4,500	\$0	\$0	\$0	\$0	\$0	\$4,500			•	
	I-95/SR-9/AUX LANES FROM PALM BCH/BROWARD C/L TO S. OF GLADES RD.	Project Development & Environme	\$6	\$0	\$0	\$0	\$0	\$0	\$6		•		
	SR-9/I-95 WOOLBRIGHT BLVD (INTERIM INTERCHANGE)	Modify Interchange	\$14,570	\$0	\$0	\$0	\$0	\$13,407	\$1,163			•	•
	SR-9/I-95 FROM S. OF GLADES RD TO N. OF YAMATO	Add 2 Auxiliary Lanes	\$205	\$0	\$37,353	\$0	\$0	\$37,557	\$0			•	•
	SR-9/I-95 FROM NORTH OF GLADES ROAD TO SOUTH OF CONGRESS AVE	Modify Interchange	\$1,643	\$79	\$0	\$0	\$0	\$1,722	\$0			• •	• •
	SR-9/I-95 F. S OF SR-706/INDIANTOWN TO PALM BEACH/MARTIN C/L	Add 2 Lanes to build 8 Lanes	\$0	\$1,300	\$0	\$0	\$0	\$0	\$1,300			•	
-	SR-9/I-95 FROM PALM BCH/MARTIN C/L TO S OF CR-708/BRIDGE RD	Add 2 Lanes to build 8 Lanes	\$11	\$4,570	\$0	\$0	\$0	\$0	\$4,581		•	•	
	SR-9/I-95 F. S OF CR-708/BRIDGE RD. TO HIGH MEADOW	Add 2 Lanes to build 8 Lanes	\$1	\$3,710	\$0	\$0	\$0	\$3,700	\$11		•	•	
	SR-9/I-95 @ PGA BOULEVARD/CENTRAL BOULEVARD	Modify Interchange	\$56	\$0	\$0	\$0	\$0	\$56	\$0		•		
	SR-9/I-95 FROM GRIFFIN RD TO BROWARD/PALM BCH CO/L	Project Development & Environme	\$9	\$0	\$0	\$0	\$0	\$1	\$9		•		
-	SR-9/I-95 FROM BROWARD/PALM BCH C/L TO SR-706	Project Development & Environme	\$10	\$0	\$0	\$0	\$0 \$0	\$0	\$10		•		+
	SR-9/I-95 FROM MIAMI-DADE/BROWARD TO SR-842/BROWARD BLVD	Project Development & Environme	\$0	\$0	\$0	\$0	\$4,890	\$0	\$4,890		•	_	+
-	SR-9/I-95 @ DONALD ROSS ROAD VARIOUS LOCATIONS	Modify Interchange	\$2,952	\$0	\$0	\$0	\$4,070	\$2,952	\$4,070	\$578	Ħ	•	•
	SR-9/I-95 @ SR-76/KANNER HIGHWAY	Modify Interchange	\$2,952	\$5,250	\$0	\$0	\$0	\$5,250	\$0 \$0	\$2,625	+	-	•
	SR-9/I-95 FR SR-848/STIRLING RD TO N OF SR-816/OAKLAND PK BV	Add 2 Special Use Lanes	\$12	\$0,200	\$0	\$0	\$0	\$5,250	\$0	\$Z,020	•	-+	
	SR-9/I-95 FR N OF SR-848/STIRLING RD TO N OF SR-810/OARLAND PR BV	Ultimate Plan	\$12	\$1.760	\$0	\$0	\$100	\$12	\$0			•	•
4298042	SK-7/1-70 FK IN OF SK-848/STIKLING TO S OF SK-842/BKOWARD BV	Ullimate Plan	<u>۵</u> 0	\$1,70U	\$0	<u>۵</u> 0	\$100	<u>۵</u> 0	\$1,80U			-	•

#### All Values in Thousands of "As Programmed" Dollars

Local Funds are provided as part of project total cost.

PD&E - Project Development & Environmental

#### PE - Preliminary Engineeri

#### CON - Construction & Support (may Include Gran



#### **District 4 SIS Interstate Plan**

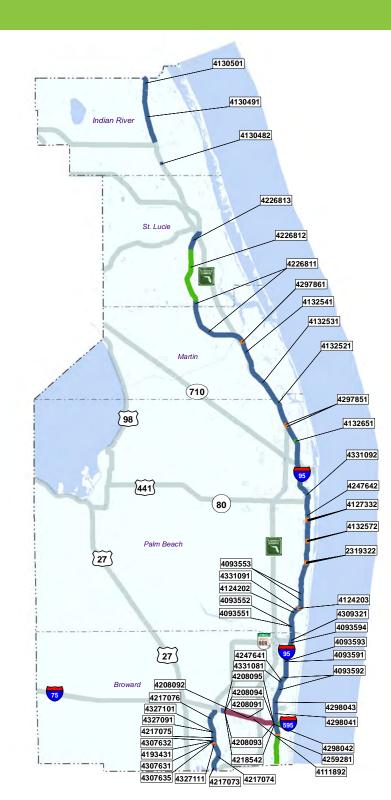


MAP ID	FACILITY	DESCRIPTION	2014	2015	2016	2017	2018	TOTAL DISTRICT MANAGED	TOTAL STATE MANAGED	LOCAL FUNDS	PD&E	PE	CON
4298043	SR-9/I-95 FR S OF SR-842/BROWARD BV TO N OF SR-816/OAKLAND PK	Ultimate Plan	\$0	\$2,084	\$0	\$0	\$0	\$0	\$2,084			•	
4309321	SR-9/I-95 FR S. OF SW 10TH ST TO S. OF HILLSBORO BLVD.	Add 2 Auxiliary Lanes	\$9,801	\$0	\$0	\$0	\$0	\$9,801	\$0			•	•
4331081	SR-9/I-95 FROM N. OF STIRLING RD TO PALM BEACH CO LINE	Preliminary Engineering	\$3,112	\$0	\$0	\$0	\$0	\$3,112	\$0			•	
4331091	SR-9/I-95 FROM BROW/PALM BCH CO LIN TO LINTON BLVD.	Preliminary Engineering	\$1,069	\$0	\$0	\$0	\$0	\$1,069	\$0			•	
4331092	SR-9/I-95 FROM LINTON BLVD. TO INDIANTOWN RD.	Preliminary Engineering	\$10	\$0	\$0	\$0	\$0	\$10	\$0			•	
4193431	SR-93/I-75 FROM N OF HEFT,BR/DADE CL TO I-595	Project Development & Environme	\$1	\$0	\$0	\$0	\$0	\$1	\$0		•		
4307631	SR-93/I-75 FROM N OF HEFT,BR/DADE CL TO I-595	Preliminary Engineering	\$3	\$0	\$0	\$0	\$0	\$3	\$0			•	
4307632	SR-93/I-75 FROM N OF HEFT,BR/DADE CL TO I-595	Preliminary Engineering	\$4,452	\$2,190	\$1,460	\$1,460	\$0	\$8,102	\$1,460			•	•
4307635	SR-93/I-75 MIAMI-DADE/BROWARD CL TO I-595	Preliminary Engineering	\$1,166	\$0	\$0	\$0	\$0	\$0	\$1,166			•	
4217073	SR-93/I-75 ML SYSTEM FR MIAMI-DADE/BROWARD CL TO S. OF MIRAMAR PARK	Managed Lanes	\$38,932	\$0	\$0	\$0	\$0	\$3,089	\$35,843			•	•
4217074	SR-93/I-75 ML SYSTEM FR S OF MIRAMAR PKWY INTG TO S OF SHERIDAN ST	Managed Lanes	\$112,096	\$0	\$0	\$0	\$0	\$14,981	\$97,114			•	, •
4217075	SR-93/I-75 ML SYSTEM FR S OF SHERIDAN ST INTRG TO N OF GRIFFIN ROAD	Managed Lanes	\$118,379	\$0	\$0	\$0	\$0	\$18,746	\$99,633			•	, •
4217076	SR-93/I-75 ML SYSTEM FR N OF GRIFFIN ROAD TO I-595	Managed Lanes	\$96,143	\$0	\$0	\$0	\$0	\$106	\$96,037			•	•
		ANNUAL TOTALS	\$607,588	\$224,991	\$213,974	\$206,519	\$369,562	\$393,940	\$1,228,691	\$3,203			

All Values in Thousands of "As Programmed" Dollars

PD&E - Project Development & Environmental; PE - Preliminary Engineering; Local Funds are provided as part of project total cost.

ROW - Right-of-Way; CON - Construction & Support (may Include Grant:



First F	RICT 4 ive Years ate Plan	$\bigcirc$									
STRAT	EGIC INTERMO	DAL SYSTEM									
Cap	Capacity Improvement Projects										
Ad	Adopted Work Program										
FY 20	13/2014 through F (as of July 1, 20										
LEGEND											
LEGEND											
Project	Project Phase										
P	Project Development & Environment										
P	Preliminary Engineering										
R	ght-Of-Way										
C	onstruction										
NOTES											
Projects co	lor coded by highest	project phase.									
Some proje	ects may overlap on r	nap.									
Project cos	ts are subject to char	nge.									
W S E	0 5 10 Mile										
0	HIGHWAY	Stangle Harmadal Types									

This Page is intentionally left blank



#### District 4 SIS Non-Interstate Plan

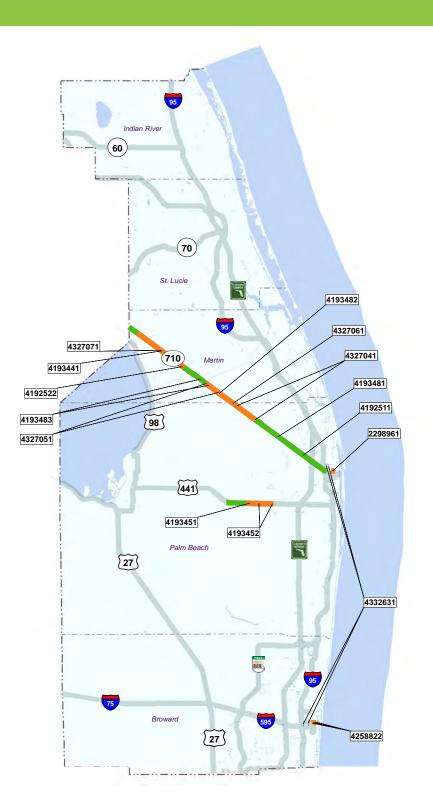


MAP ID	FACILITY	DESCRIPTION	2014	2015	2016	2017	2018	TOTAL DISTRICT MANAGED	TOTAL STATE MANAGED	local Funds	PD&E PE	ROW CON
4332631	DISTRICTWIDE SIS NHS CONNECTORS PALM BEACH & BROWARD	Project Development & Environme	\$755	\$0	\$0	\$0	\$0	\$5	\$750		•	
4258822	PORT EVERGLADES SPANGLER BLVD BYPASS ROAD TO SR-5/US-1	New Road	\$0	\$27,600	\$0	\$0	\$0	\$27,600	\$0	\$13,800		•
4193481	SR-710 FROM PBC/MARTIN CO /LINE TO CONGRESS AVE	Project Development & Environme	\$4	\$0	\$0	\$0	\$0	\$4	\$0		•	
2298961	SR-710/BEELINE HWY FROM W OF AUSTRALIAN AVE TO OLD DIXIE HWY	Add 2 Lanes to build 4 Lanes	\$9,556	\$700	\$23,777	\$0	\$0	\$8,714	\$25,319		•	• •
4192511	SR-710/BEELINE HWY FROM PGA BLVD TO BLUE HERON BLVD	Add 2 Lanes to build 4 Lanes	\$0	\$0	\$2,421	\$0	\$0	\$2,421	\$0		•	
4327041	SR-710/BEELINE HWY FROM W. OF INDIANTOWN RD TO W. OF PRATT WHITNEY	Add 2 Lanes to build 4 Lanes	\$35,438	\$0	\$0	\$0	\$0	\$35,438	\$0		•	
4327051	SR-710/BEELINE HWY FROM E. OF SR-76 TO PALM BEACH/MARTIN CL	Add 2 Lanes to build 4 Lanes	\$2,520	\$3,960	\$0	\$60,216	\$0	\$66,696	\$0		•	• •
4327061	SR-710/BEELINE HWY FROM PALM BEACH/MARTIN CL TO W. OF INDIANTOWN R	Add 2 Lanes to build 4 Lanes	\$9,764	\$0	\$0	\$0	\$0	\$9,764	\$0		•	•
4327071	SR-710/BEELINE HWY FROM MP 2.0 TO W. OF SW FOX BROWN RD	Add 2 Lanes to build 4 Lanes	\$13,509	\$0	\$0	\$0	\$0	\$13,509	\$0		•	•
4192522	SR-710/WARFIELD BLVD FR MARTIN POWER PLANT TO CR609/SW ALLAPATTAH	Add 2 Lanes to build 4 Lanes	\$1	\$0	\$0	\$0	\$0	\$1	\$0		•	
4193441	SR-710/WARFIELD BLVD FROM MARTIN/OKEE CO/LINE TO CR-609/ALLAPATTAH	Project Development & Environme	\$1	\$0	\$0	\$0	\$0	\$1	\$0		•	
4193482	SR-710/WARFIELD BLVD FROM EAST OF SR-76 TO PBC/MARTIN CO LINE	Project Development & Environme	\$3	\$0	\$0	\$0	\$0	\$3	\$0		•	
4193483	SR-710/WARFIELD BLVD FROM CR-609/ALLAPATTAH RD TO EAST OF SR-76	Project Development & Environme	\$2	\$0	\$0	\$0	\$0	\$2	\$0		•	
4193451	SR-80 FROM CR-880 TO FOREST HILL BLVD	Project Development & Environme	\$5	\$0	\$0	\$0	\$0	\$5	\$0		•	
4193452	SR-80 FR WEST OF LION CO SAFARI RD TO FOREST HILL/CRESTWOOD BL	Project Development & Environme	\$867	\$0	\$0	\$0	\$34,525	\$35,392	\$0		•	• •
		ANNUAL TOTALS	\$72,425	\$32,260	\$26,198	\$60,216	\$34,525	\$199,555	\$26,069	\$13,800		

All Values in Thousands of "As Programmed" Dollars

PD&E - Project Development & Environmental; PE - Preliminary Engineering; Local Funds are provided as part of project total cost.

ROW - Right-of-Way; CON - Construction & Support (may Include Grants



**DISTRICT 4** First Five Years Non-Interstate Plan STRATEGIC INTERMODAL SYSTEM Capacity Improvement Projects **Adopted Work Program** FY 2013/2014 through FY 2017/2018 (as of July 1, 2013) LEGEND **Project Phase** Project Development & Environment Preliminary Engineering Right-Of-Way Construction NOTES Projects color coded by highest project phase. Some projects may overlap on map. Project costs are subject to change. 0 5 10 20 Miles HIGHWAY



#### Turnpike Enterprise SIS Plan

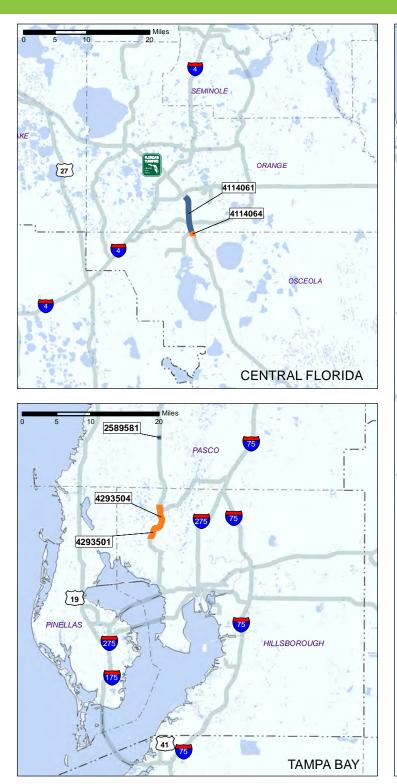


MAP ID	FACILITY	DESCRIPTION	2014	2015	2016	2017	2018	TOTAL DISTRICT MANAGED	TOTAL STATE MANAGED	LOCAL FUNDS	PD&E	PE	NON NON
4293291	BIRD RD INTERSECTION IMPROVEMENTS (HEFT MP 23)	Modify Interchange	\$4,563	\$0	\$0	\$0	\$0	\$4,563	\$0		•	•	•
4233732	GOLDEN GLADES INTCH. IMPROVEMENTS (MAINLINE SPUR MP 0X)	Modify Interchange	\$0	\$6,000	\$6,743	\$63,506	\$0	\$76,249	\$0		•	•	• •
2519381	H.E.F.T. (SR821) / I-75 INTCHG (MP 39)	Modify Interchange	\$1	\$0	\$0	\$0	\$0	\$1	\$0		•		
4293281	HEFT AUXILIARY LANES FROM NW 57 AVE TO MIRAMAR TOLL PLAZA (MP 43 - 4	Add 2 Auxiliary Lanes	\$0	\$0	\$0	\$0	\$3,973	\$3,973	\$0		•	•	
4233712	HEFT/NW 57TH AVENUE INTERCHANGE IMPROVEMENT	Modify Interchange	\$0	\$4,085	\$0	\$0	\$0	\$4,085	\$0				•
4150517	HEFT-SR836 EXPRESS L ANES DIRECT CONNECT RAMPS (MP 26)	Managed Lanes	\$0	\$0	\$49,328	\$0	\$0	\$49,328	\$0		•	•	•
4060991	HOLLYWOOD BLVD / TPK (SR820 / SR91) INTCHG MODIFICATION (MP 49)	Modify Interchange	\$9	\$0	\$0	\$0	\$1,800	\$1,809	\$0		•	•	•
	KENDALL DRIVE RAMP INTERSECTION MODIFICATION (HEFT MP 20)	Modify Interchange	\$3,330	\$0	\$0	\$0	\$0	\$3,330	\$0		•	•	•
4336261	KILLIAN PARKWAY PARTIAL INTERCHANGE NORTH ONLY (HEFT MP 19.4)	Modify Interchange	\$0	\$0	\$33,091	\$0	\$0	\$33,091	\$0			•	•
4293331	OKEECHOBEE BLVD SOUTHBOUND RAMP IMPROVEME NT (MP99)	Modify Interchange	\$1,058	\$0	\$0	\$0	\$0	\$1,058	\$0				•
4293341	PGA BLVD INTERCHANGE IMPROVEMENTS (TPK MP 109)	Modify Interchange	\$1,131	\$0	\$0	\$0	\$0	\$1,131	\$0				•
2589581	RIDGE RD / SUNCOAST PKWY (SR 589) INTERCHANGE	New Interchange	\$2	\$0	\$0	\$0	\$0	\$2	\$0		•	•	
4061031	SUNRISE BLVD / TPK INTERCHANGE MODIFICATION (SR 838 / SR 91) (MP 58)	Modify Interchange	\$5,366	\$76,763	\$0	\$0	\$0	\$82,129	\$0		•	• •	• •
4293241	TPK AUXILIARY LANES FROM LANTANA PLAZA TO LAKE WORTH RD (MP 88-93)	Add 2 Auxiliary Lanes	\$0	\$0	\$0	\$0	\$961	\$961	\$0			•	
4193361	TPK RAMPS FROM I-595 TO GRIFFIN ROAD SB WORK	Modify Interchange	\$1,071	\$0	\$0	\$0	\$0	\$6	\$1,064			(	• •
4193381	TURNPIKE AUX LANES NB FROM I-595 TO SO. OF PETERS RD. MP55.9 - 56.4	Add 2 Auxiliary Lanes	\$206	\$0	\$0	\$0	\$0	\$206	\$0				•
4114061	TURNPIKE WIDENING OSCEOLA COUNTY LINE TO BEACHLINE, MP 249-254	Add 2 Lanes to build 6 Lanes	\$0	\$800	\$0	\$0	\$0	\$800	\$0			•	
4114064	TURNPIKE WIDENING SOUTH OF OSCEOLA PARKWAY TO OSCEOLA COUNTY L	Add 4 Lanes to build 8 Lanes	\$2	\$0	\$0	\$0	\$0	\$2	\$0				•
4150511	WIDEN HEFT - S OF KI LLIAN PKWY TO N OF SW72ST (19.4-21.87)INC EXP LANE	Add 2 Lanes to build 8 Lanes	\$76,307	\$0	\$834	\$0	\$0	\$77,141	\$0			•	•
4060961	WIDEN HEFT- N OF EUR EKA TO S OF KILLIAN PKWY(14.5-19.4) INC EXP LANES	Add 2 Auxiliary Lanes	\$45,371	\$0	\$0	\$0	\$0	\$15,945	\$29,426	\$14,561		•	•
4271461	WIDEN HEFT N OF SW72 TO BIRD RD)(MP21.873-23.8)(6TO10) INC EXPRESS LN	Add 2 Auxiliary Lanes	\$64,649	\$0	\$0	\$0	\$0	\$64,649	\$0			•	•
4154881	WIDEN HEFT- SW 216TH ST TO N OF EUREKA DR MP11 .8-14.5 INC EXPRESS L	Add 2 Lanes to build 8 Lanes	\$350	\$0	\$0	\$0	\$0	\$350	\$0			•	
4150514	WIDEN HEFT, BIRD RD - SR836(MP23.8-26) (6 TO 10 LANES) INC. EXPRESS LANE	Add 4 Lanes to build 10 Lanes	\$0	\$124,641	\$0	\$0	\$0	\$124,641	\$0			•	•
4233722	WIDEN HEFT-SW 288 ST TO SW216 ST (MP5-11.8) 4 TO6 LNS INC. EXPRESS LNS	Add 2 Lanes to build 6 Lanes	\$2	\$62,112	\$0	\$0	\$0	\$62,113	\$0		•	•	•
4061441	WIDEN TPK(SR91) LANTANA TOLL PLAZA - LAKE WORTH RD(SR802) (MP88-93)	Add 2 Lanes to build 6 Lanes	\$0	\$0	\$0	\$0	\$2,000	\$2,000	\$0		•	•	
4060951	WIDEN TPK(SR91) FROM H.E.F.T. (SR821) TO N OF JOHNSON ST (6TO8 LANES)	Add 2 Lanes to build 8 Lanes	\$1	\$0	\$0	\$0	\$0	\$1	\$0				•
4060954	WIDEN TPK(SR91) FROM N OF JOHNSON ST TO GRIFFIN RD (SR818) (6TO8)	Add 2 Lanes to build 8 Lanes	\$2	\$0	\$0	\$0	\$0	\$2	\$0			(	•
4159271	WIDEN TPK(SR91) FROM SAWGRASS (SR869) TO PALM BEACH CTY LINE (MP 7	Add 2 Lanes to build 8 Lanes	\$1	\$0	\$0	\$0	\$0	\$1	\$0		•		
4293501	WIDEN VETERANS FROM S OF GUNN TO SUGARWOOD MAINLINE PLAZA (MP 9	Add 2 Lanes to build 6 Lanes	\$61,286	\$0	\$0	\$0	\$0	\$61,286	\$0		•	•	•
4293504	WIDEN VETERANS FROM SUGARWOOD MAINLINE PLAZA TO VAN DYKE RD (M	Add 4 Lanes to build 8 Lanes	\$250	\$69,987	\$0	\$0	\$0	\$70,237	\$0		•	•	•
		ANNUAL TOTALS	\$264,958	\$344,388	\$89,996	\$63,506	\$8,734	\$741,090	\$30,490	\$14,561			

Local Funds are provided as part of project total cost.

PD&E - Project Development & Environmental; PE - Preliminary Engineering;

CON - Construction & Support (may Include Grant













## Statewide SIS Modal Plan



MAP ID		DESCRIPTION	2014	2015	2016	2017	2018	TOTAL STATE MANAGED	LOCAL FUNDS	PD&E	PE ROW	CON GRANT
Avia	tion Capacity Improvements		1	1	r		T	1	T			
4314131	1 SOUTHWEST FLORIDA INTERNATIONAL AIRPORT CAPITAL IMPROVEMENT	AIRPORTS	\$0	\$0	\$0	\$1,750	\$0	\$875	\$875	•		
4184251	1 SOUTHWEST FLORIDA INTERNATIONAL AIRPORT MIDFIELD ENTRANCE ROAD	INTERMODAL	\$0	\$2,917	\$0	\$0	\$0	\$2,917		•		
4206521	1 SOUTHWEST FLORIDA INT'L ARP - PARALLEL RUNWAY 6R/24L PHASE I	RUNWAYS	\$7,259	\$6,000	\$8,000	\$0	\$16,542	\$8,271	\$29,529	•		
4283631	3 NORTHWEST FL BEACHES INTERNATIONAL AIRPORT CONST CROSSWIND RUNWAY	RUNWAYS	\$20,000	\$0	\$0	\$0	\$0	\$10,000	\$10,000	•		
4283633	3 NORTHWEST FL BEACHES INTERNATIONAL AIRPORT EXPAND TERMINAL APRON	APRON	\$0	\$0	\$0	\$0	\$2,600	\$1,300	\$1,300	•		
4296092	3 PENSACOLA GULF COAST REGIONAL AIRPORT	AIRPORTS	\$0	\$0	\$0	\$0	\$3,000	\$1,500	\$1,500	•		
4296093	3 PENSACOLA GULF COAST REGIONAL AIRPORT	AIRPORTS	\$0	\$0	\$0	\$0	\$851	\$176	\$675	•		
4077041	4 FORT LAUDERDALE - HOLLYWOOD INTERNATIONAL RUNWAY 9R/27L EXTENSION	RUNWAYS	\$10,500	\$22,858	\$30,525	\$27,397	\$0	\$27,775	\$63,506	•		
4332751	5 BREVARD-MELB INTL MULTI-MODAL CARGO FACILIT Y	CARGO	\$0	\$0	\$0	\$0	\$600	\$300	\$300	•		
4312021	5 BREVARD-MELBOURNE IN T'L CONSTRUCT TAXIWAY J & RUNWAY 9L EXTENSION	TAXIWAYS	\$0	\$0	\$0	\$2,000	\$0	\$1,000	\$1,000	•		
4312011	5 ORANGE-ORLANDO INT'L DOWDEN ROAD EXTENSION	ACCESS	\$0	\$0	\$0	\$0	\$30,000	\$15,000	\$15,000	•		
4183181	5 ORANGE-ORLANDO INT'L INTERIM WIDENING OF SOUTH ACCESS ROAD	ACCESS	\$0	\$10,579	\$0	\$0	\$0	\$7,515	\$3,064	•		
4332781	5 SEMINOLE-ORL SANFORD EXTEND RUNWAY 18-36	RUNWAYS	\$0	\$0	\$0	\$0	\$8,800	\$4,400	\$4,400	•		
4332731	5 VOLUSIA-DAY BCH INTL REALIGN AIRPORT ENTRANCE	RELOCATION	\$0	\$0	\$0	\$0	\$5,000	\$2,500	\$2,500	•		
4332701	5 VOLUSIA-DAY BCH INTL TRANSPORTATION LOOP ROAD	ACCESS	\$0	\$0	\$0	\$0	\$5,500	\$2,750	\$2,750	•		
4315371	5 VOLUSIA-DAYTONA BCH REALIGN BELLEVUE AVENUE	RELOCATION	\$0	\$0	\$0	\$0	\$5,000	\$2,500	\$2,500	•		
4292711	6 MIAMI INT'L AIRPORT PERIMETER ROAD WIDENING & REALIGNMENT	ACCESS	\$0	\$0	\$100	\$3,864	\$11,072	\$5,536	\$9,500	•		
4208081	7 TAMPA INTERNATIONAL AIRPORT	TAXIWAYS	\$0	\$0	\$10,800	\$0	\$0	\$5,400	\$5,400	•		
4313001	7 TAMPA INTERNATIONAL AIRPORT	AIRPORTS	\$0	\$0	\$0	\$10,000	\$0	\$5,000	\$5,000	•		
4333391	9 SPACEPORT LAUNCH SUPPORT FACILITY IMPROVEMENTS	LAUNCH COMPLEX	\$0	\$0	\$10,000	\$5,000	\$5,000	\$20,000		•		
		ANNUAL TOTALS	\$37,759	\$42,354	\$59,425	\$50,011	\$93,965	\$124,715	\$158,799			

All Values in Thousands of "As Programmed" Dollars

PD&E - Project Development & Environmental; PE - Preliminary Engineering; Local Funds are provided as part of total project cost.

ROW - Right-of-Way; CON - Construction & Support (may include Grants



## Statewide SIS Modal Plan



MAP ID	D FACILITY	DESCRIPTION	2014	2015	2016	2017	2018	TOTAL STATE MANAGED	LOCAL FUNDS	PD&E PF	ROW	CON GRANT
Rail (	Capacity Improvements						1		1			
4313561	1 S CENTRAL FL EXPRESS BRIDGE UPGRADES	BRIDGE	\$0	\$7,820	\$0	\$0	\$0	\$3,910	\$3,910			•
4335151	1 S. CENTRAL FLORIDA EXPRESS INTERCHANGE TRACK S	TRACK UPGRADE	\$0	\$0	\$0	\$5,000	\$0	\$3,750	\$1,250			•
4206761	1 SOUTHWEST FLORIDA RAIL CORRIDOR	PRESERVE	\$0	\$3,062	\$0	\$0	\$0	\$3,062				•
4314501	2 FEC SIS FOR R/R BOWDEN INTERMODAL YARD IMPROVEMENTS	RAIL YARD	\$0	\$14,360	\$0	\$0	\$0	\$7,180	\$7,180			•
4126487	2 JAXPORT-INTERMODAL CONTAINER TRANSFER FACILITY RAIL IMPROVEMENT	INTERMODAL	\$15,000	\$0	\$0	\$0	\$0	\$10,000	\$5,000			•
4181843	3 BAY LINE R/R TRACK UPGRADE	TRACK UPGRADE	\$8,578	\$0	\$0	\$0	\$0	\$6,434	\$2,145			•
4187342	4 FEC SIS FOR R/R FROM HYPOLUXO TO VILLA RICA	DOUBLE TRACK	\$0	\$37,764	\$0	\$0	\$0	\$18,882	\$18,882			•
4170315	4 SFECC CORRIDOR TRANSIT ALT, FROM MIAMI TO POMPANO BEACH	PASSENGER RAIL	\$7,000	\$0	\$0	\$0	\$0	\$7,000		•		
4170316	4 SFECC CORRIDOR TRANSIT ALT, FROM POMPANO BEACH TO WEST PALM BEACH	PASSENGER RAIL	\$7,350	\$0	\$0	\$0	\$0	\$7,350		•		
4170317	4 SFECC CORRIDOR TRANSIT ALT, FROM WEST PALM BEACH TO JUPITER	PASSENGER RAIL	\$3,150	\$0	\$0	\$0	\$0	\$3,150		•		
4304581	4 SFRTA/TRI-RAIL BOCA RATON NEW STATION	RAIL	\$0	\$0	\$0	\$1,500	\$8,500	\$1,500	\$8,500	•		
4312471	6 FEC MIAMI FREIGHT FORWARDING YARD	RAIL YARD	\$0	\$0	\$0	\$0	\$7,076	\$3,538	\$3,538			•
4335111	6 NE 203 ST & NE 215 ST INTERSECTION IMPROVMTS BTWN US-1 & W. DIXIE HWY	PASSING TRACK/SIDING	\$2,000	\$0	\$3,600	\$0	\$0	\$5,600		•	•	
4294871	6 SFRTA FROM HIALEAH MARKET TRI- RAIL STATION TO MIC	RAIL	\$0	\$0	\$0	\$15,000	\$6,000	\$15,000	\$6,000	•		
4301271	9 FEC TRACK UPGRADE	TRACK UPGRADE	\$18,129	\$0	\$0	\$0	\$0	\$18,129		•		
4301261	9 FEC/AMTRAK PASSENGER SERVICE	PASSENGER RAIL	\$0	\$100,000	\$0	\$0	\$0	\$100,000		•		
		ANNUAL TOTALS	\$61,207	\$163,006	\$3,600	\$21,500	\$21,576	\$214,485	\$56,405			

All Values in Thousands of "As Programmed" Dollars

PD&E - Project Development & Environmental; PE - Preliminary Engineering; Local Funds are provided as part of total project cost.

ROW - Right-of-Way; CON - Construction & Support (may include Grant:



## Statewide SIS Modal Plan



MAPID   D   FACILITY   DESCRIPTION   2014   2015   2017   2018   TOTAL MAAAGED   LOCAL   W   B   B   B   B   B   B   B   B   B   B   B   B   B   B   STATE   LOCAL   W   B   B   B   STATE   LOCAL   W									TOTAL		ш			Ĭ
1 DORT MANATEE CAPTAL IMPROVEMENTS COLD STORACE WAREHOUSE SEAPORT \$1.432 \$1.77 \$0 \$5 \$2.000 \$1.452 \$1.433   4533201 1 PORT MANATEE CAPTAL IMPROVEMENTS SEAPORT \$0	MAP ID	D FACILITY	DESCRIPTION	2014	2015	2016	2017	2018			PD&	RON PE	CON	GRA
433201 1 PORT MANATE RAIL TO DOCKSDE CAPITAL IMPROVEMENTS SEAPORT \$0 \$0 \$0 \$0.0	Seap	ort Capacity Improvements												
433721 2 JAXPORT FURA PAC CONTAINER TERMINAL PROJECT SCAPORT CAPACITY PROJECT \$20.00 \$	4225901	1 PORT MANATEE CAPITAL IMPROVEMENTS COLD STORAGE WAREHOUSE	SEAPORT	\$1,638	\$14,537	\$477	\$0	\$0	\$2,500	\$14,152				
1141491 2 JAZPORT-TALLEYRAND RECONSTRUCTION OF WHARF/ BULKHEADS-PH2/CONCRET SEAPORT BERTH 50 50 51 50 54 56 51 20 A32881 2 PORT OF FERNANDINA BERTH IDREDGING SEAPORT EXPENDENCE 50 50 50 51 50	4333021	1 PORT MANATEE RAIL TO DOCKSIDE CAPITAL IMPROVEMENTS	SEAPORT	\$0	\$0	\$0	\$0	\$4,000	\$2,000	\$2,000	•			
432381 2 PORT OF FERMANDIA BERTH DEPECING \$\$EAPORT EERTH \$0 \$0 \$0 \$14,807 \$34,807 \$34,807 \$31,300 \$50,00 \$50,0	4337721	2 JAXPORT PHASE II - TRA PAC CONTAINER TERMINAL PROJECT	SEAPORT CAPACITY PROJECT	\$20,000	\$0	\$0	\$0	\$0	\$18,000	\$2,000	•			
432391 2 PURCHASE OF NEW CRAME JAXPORTICITE SEAPORT CARAFLY PROJECT \$500 \$500 \$600 \$500 \$500 \$600 \$500	4314491	2 JAXPORT-TALLEYRAND RECONSTRUCTION OF WHARF/ BULKHEADS-PH2/CONCRET	SEAPORT	\$0	\$0	\$0	\$18,000	\$0	\$9,000	\$9,000	•			
428364 (3) PORT OF PANAMA CITY BEETH 3 DREDGING SEAPORT BEETH \$0 \$0 \$0 \$0 \$1,500 \$1,500 \$1   4181822 3) PORT OF PANAMA CITY DREDGING DRCHAN \$0 \$0 \$0 \$0 \$0 \$1,500 \$1,500 \$1 \$0				\$0	\$0	\$0	\$0	\$4,867	\$3,650	\$1,217	•			
4181822 3. PORT OF PANAMA CITY DERDGING DRCHAN \$0 \$0 \$0 \$0. \$1.500 \$1.500 \$1.500 \$1.600 \$0 \$0 \$0 \$0.00 \$0.00 \$0.00 \$0.00 \$0.00 \$0.00 \$0.00 \$0.00 \$0.00 \$0.00 \$0.00 \$0.000 \$0.	4332891	2 PURCHASE OF NEW CRANE JAXPORT ICTF	SEAPORT CAPACITY PROJECT	\$0	\$0	\$0	\$0	\$12,000	\$6,000	\$6,000	•			
4301231 4 PORT EVERCIADES NEW BULKHEAD AT BERTHS 9 AND 10 SEAPORT \$6,000 \$0	4283646	3 PORT OF PANAMA CITY BERTH 3 DREDGING	SEAPORT BERTH	\$0	\$0	\$0	\$0	\$2,700	\$1,350	\$1,350	•			
4 PORT EVERCIADES POST PANAMAX CRANE FOR ICTF SEAPORT CAPACITY PROJECT \$0 \$0 \$0 \$12,000 \$50,000 \$6,000 \$0 \$19,000 \$10,200 \$10,000 \$17,218 \$0 \$10,000 \$10,200	4181822	3 PORT OF PANAMA CITY DREDGING	DRCHAN	\$0	\$0	\$0	\$3,000	\$0	\$1,500					
4305961 4 PORT EVERGLADES SOUTHPORT TURNING NOTCH EXPANSION SEAPORT 50 \$17,218 \$0 \$18,000 \$0 \$19,000 \$16,218 • • •   4312031 5 BREVARD-ORT CANAVERAL PORT AUTHORITY WEST TURN BASIN CHANNEL WIDENING DRCIAN \$27,733 \$0 \$0 \$00 \$10,000 \$17,733 •	4301231	4 PORT EVERGLADES NEW BULKHEAD AT BERTHS 9 AND 10	SEAPORT	\$6,000	\$0	\$0	\$0	\$0	\$3,000	\$3,000	•			
431201 5 BREVARD-CANAVERAL PO RT AUTHORITY WEST TURN BASIN CHANNEL WIDENING DRCHAN \$27,733 \$0	4333001	4 PORT EVERGLADES POST PANAMAX CRANE FOR ICTF	SEAPORT CAPACITY PROJECT	\$0	\$0	\$0	\$0	\$12,000	\$6,000	\$6,000	•			
4332601 5 BREVARD-PORT CANAVER AL DEVELOP ON PORT RAILACCESS ACCESS \$0 \$0 \$10.000 \$5,000 \$0 <td>4305961</td> <td>4 PORT EVERGLADES SOUTHPORT TURNING NOTCH EXPANSION</td> <td>SEAPORT</td> <td>\$0</td> <td>\$17,218</td> <td>\$0</td> <td>\$18,000</td> <td>\$0</td> <td>\$19,000</td> <td>\$16,218</td> <td>•</td> <td></td> <td></td> <td></td>	4305961	4 PORT EVERGLADES SOUTHPORT TURNING NOTCH EXPANSION	SEAPORT	\$0	\$17,218	\$0	\$18,000	\$0	\$19,000	\$16,218	•			
422332 5 PORT CANAVERAL NORTH SIDE DEVELOPMENT CONTAINER YARD EXPANSION SEAPORT CONTAINER YARD \$0 \$19,500 \$0 \$0 \$10 \$0 \$10,500 \$0 \$10,400 \$0 \$12,374 \$1 \$12,000 \$6,000 \$12,374 \$1 \$12,074 \$1 \$12,520 \$12,374 \$1 \$12,040 \$12,374 \$1 \$12,040 \$12,374 \$1 \$12,040 \$12,374 \$1 \$12,520 \$12,374 \$12,500 \$12,374 \$12,500 \$12,374 \$1 \$12,520 \$12	4312031	5 BREVARD-CANAVERAL PO RT AUTHORITY WEST TURN BASIN CHANNEL WIDENING	DRCHAN	\$27,733	\$0	\$0	\$0	\$0	\$10,000	\$17,733	•			
4311261 6 PORT OF MIAMI FROM PORT OF MIAMI (POM) TO POST PANAMAX CRANES SEAPORT \$5,000 \$0 \$1,374 \$12,000 \$6,000 \$12,374 •	4332801	5 BREVARD-PORT CANAVER AL DEVELOP ON PORT RAIL ACCESS	ACCESS	\$0	\$0	\$0	\$0	\$10,000	\$5,000	\$5,000	•			
2544522 6 PORT OF MIAMI SOUTH FISHERMAN'S CHANNEL DRCORR \$39,465 \$0 0 </td <td>4225332</td> <td>5 PORT CANAVERAL NORTH SIDE DEVELOPMENT CONTAINER YARD EXPANSION</td> <td>SEAPORT CONTAINER YARD</td> <td>\$0</td> <td>\$19,500</td> <td>\$0</td> <td>\$0</td> <td>\$0</td> <td>\$9,750</td> <td>\$9,750</td> <td>•</td> <td></td> <td></td> <td></td>	4225332	5 PORT CANAVERAL NORTH SIDE DEVELOPMENT CONTAINER YARD EXPANSION	SEAPORT CONTAINER YARD	\$0	\$19,500	\$0	\$0	\$0	\$9,750	\$9,750	•			
4313021 7 PORT OF TAMPA SEAPORT \$0 <	4311261	6 PORT OF MIAMI FROM PORT OF MIAMI (POM) TO POST PANAMAX CRANES	SEAPORT	\$5,000	\$0	\$0	\$1,374	\$12,000	\$6,000	\$12,374	•			
4228262 7 PORT OF TAMPA CONTAINER YARD IMPROVEMENTS SEAPORT CONTAINER YARD \$0 \$20 \$0 \$0 \$10,400	2544522	6 PORT OF MIAMI SOUTH FISHERMAN'S CHANNEL	DRCORR	\$39,465	\$0	\$0	\$0	\$0	\$886	\$38,579	•			
4332401 7 TAMPA PORT AUTHORITY SEAPORT \$0 \$124,036 \$162,523 ************************************	4313021	7 PORT OF TAMPA	SEAPORT	\$0	\$0	\$0	\$6,250	\$0	\$5,000	\$1,250	•			
ANNUAL TOTALS \$99,836 \$72,055 \$477 \$46,624 \$67,567 \$124,036 \$162,523   Transit Capacity Improvements   4314081 1 SOUTHWEST FLORIDA MULTIMODAL CORRIDOR STUDY PTO STUDIES \$0 \$0 \$0 \$500 \$5,900 •	4228262	7 PORT OF TAMPA CONTAINER YARD IMPROVEMENTS	SEAPORT CONTAINER YARD	\$0	\$20,800	\$0	\$0	\$0	\$10,400	\$10,400	•			
Transit Capacity Improvements   4314081 1 SOUTHWEST FLORIDA MULTIMODAL CORRIDOR STUDY PTO STUDIES \$0 \$0 \$0 \$500 \$0 \$500 \$0 \$200 \$0 \$500 \$0 \$200 \$0 \$500 \$0 \$500 \$0 \$500 \$0 \$500 \$0 \$500 \$0 \$500 \$0 \$200 \$0 \$500 \$0 \$500 \$0 \$200 \$0 \$500 \$0 \$500 \$0 \$200 \$0 \$500 \$0 \$500 \$0 \$200 \$0 \$500 \$0 \$500 \$0 \$500 \$0 \$200 \$0 \$500 \$0 \$500 \$0 \$200 \$0 \$500 \$0 \$500 \$0 \$1620 \$0 \$1620 \$0 \$1620 \$0 \$1620 \$0 \$1620 \$0 \$1620 \$0 \$1633351 7 USF TO WESLEY CHAPEL SIS TRANSIT PROJECT PTO STUDIES \$0 \$0 \$0 \$0 \$0 \$0 \$0 \$1620 \$0 \$1620 \$0 \$1620 \$0 \$1620<	4332401	7 TAMPA PORT AUTHORITY	SEAPORT	\$0	\$0	\$0	\$0	\$10,000	\$5,000	\$5,000	•			
4314081 1 SOUTHWEST FLORIDA MULTIMODAL CORRIDOR STUDY PTO STUDIES \$0 \$0 \$0 \$500 \$0 \$500 \$0 \$20   4297671 4 SFRTA LAYOVER MAINTENANCE FACILITY W/RTA RAIL YARD \$0 \$0 \$0 \$0 \$5,900 \$5,900 \$5,900 \$ \$ \$   4129948 5 CENTRAL FLORIDA COMMUTER RAIL SYSTEM OPERATIONS AND MAINTENANC PASSENGER RAIL \$13,471 \$10,858 \$20,141 \$22,637 \$32,768 \$56,385 \$ \$ \$   41313351 7 I-75 FROM MANATEE/SARASOTA TO WESLEY CHAPEL PTO STUDIES \$0 \$0 \$0 \$1,620 \$0 \$1,620 \$ \$ \$   4313351 7 USF TO WESLEY CHAPEL SIS TRANSIT PROJECT PTO STUDIES \$0 \$0 \$0 \$1,620 \$ <			ANNUAL TOTALS	\$99,836	\$72,055	\$477	\$46,624	\$67,567	\$124,036	\$162,523				
4314081 1 SOUTHWEST FLORIDA MULTIMODAL CORRIDOR STUDY PTO STUDIES \$0 \$0 \$0 \$500 \$0 \$500 \$0 \$20   4297671 4 SFRTA LAYOVER MAINTENANCE FACILITY W/RTA RAIL YARD \$0 \$0 \$0 \$0 \$5,900 \$5,900 \$5,900 \$ \$ \$   4129948 5 CENTRAL FLORIDA COMMUTER RAIL SYSTEM OPERATIONS AND MAINTENANC PASSENGER RAIL \$13,471 \$10,858 \$20,141 \$22,637 \$32,768 \$56,385 \$ \$ \$   41313351 7 I-75 FROM MANATEE/SARASOTA TO WESLEY CHAPEL PTO STUDIES \$0 \$0 \$0 \$1,620 \$0 \$1,620 \$ \$ \$   4313351 7 USF TO WESLEY CHAPEL SIS TRANSIT PROJECT PTO STUDIES \$0 \$0 \$0 \$1,620 \$ <	Trans	vit Canacity Improvements												
4297671 4 SFRTA LAYOVER MAINTENANCE FACILITY W/RTA RAIL YARD \$0 \$0 \$0 \$5,900 \$5,900 •				¢0	¢0	¢0	¢500	¢0	¢500	1				
4129948 5 CENTRAL FLORIDA COMMUTER RAIL SYSTEM OPERATIONS AND MAINTENANC PASSENGER RAIL \$13,471 \$10,858 \$20,141 \$22,637 \$32,768 \$56,385 •											_	_	$\left  - \right $	
4313351 7 I-75 FROM MANATEE/SARASOTA TO WESLEY CHAPEL PTO STUDIES \$0 \$0 \$1,620 \$1,620 \$0 \$1,620 \$0 \$1,620 \$0 \$1,620 \$0 \$1,31351 7 USF TO WESLEY CHAPEL SIS TRANSIT PROJECT PTO STUDIES \$0 \$0 \$0 \$2,780 \$0 \$2,780 \$0 \$2,780 \$0 \$2,780 \$0 \$2,780 \$0 \$1,620 \$0 \$1,620 \$0 \$1,620 \$0 \$1,31351 7 WESTSHORE TO INVERNESS SIS TRANSIT PROJECT PTO STUDIES \$0 \$0 \$0 \$1,620 \$0 \$1,620 \$0 \$1,620 \$0				+-				1.1.1.1.1		¢54 005	-	_	–	
4313591 7 USF TO WESLEY CHAPEL SIS TRANSIT PROJECT PTO STUDIES \$0 \$0 \$2,780 \$0 \$2,780 •										\$56,385				
4313581 7 WESTSHORE TO INVERNESS SIS TRANSIT PROJECT PTO STUDIES \$0 \$0 \$1,620 \$1,620 •													$\left  - \right $	
ANNUAL TOTALS \$13,471 \$10,858 \$20,141 \$28,567 \$28,537 \$45,188 \$56,385   Multi-Modal Capacity Improvements Intermodal Capacity Improvements   4314141 1 ROSA PARKS DOWNTOWN INTERMODAL CAPACITY IMPROVEMENTS INTERMODAL \$0 \$0 \$0 \$6,000 \$6,000 •											-	—		
Multi-Modal Capacity Improvements   4314141 1 ROSA PARKS DOWNTOWN INTERMODAL CAPACITY IMPROVEMENTS INTERMODAL \$0 \$0 \$0 \$6,000 \$6,000 •	4313581	/ WESTSHORE TO INVERNESS SIS TRANSIT PROJECT								¢F( 205	•			
431414 1 ROSA PARKS DOWNTOWN INTERMODAL CAPACITY IMPROVEMENTS INTERMODAL \$0 \$0 \$0 \$6,000 \$6,000 • <th< td=""><td></td><td></td><td>ANNUAL TOTALS</td><td>\$13,471</td><td>\$10,858</td><td>\$20,141</td><td>\$28,567</td><td>\$28,537</td><td>\$45,188</td><td>\$56,385</td><td></td><td></td><td></td><td></td></th<>			ANNUAL TOTALS	\$13,471	\$10,858	\$20,141	\$28,567	\$28,537	\$45,188	\$56,385				
4129942 5 CENTRAL FLORIDA COMMUTER RAIL SYSTEM PASSENGER RAIL \$4,289 \$0 \$0 \$0 \$0 \$0 \$0 \$2,145 \$2,145 • •	Multi	-Modal Capacity Improvements												
	4314141	1 ROSA PARKS DOWNTOWN INTERMODAL CAPACITY IMPROVEMENTS	INTERMODAL	\$0	\$0	\$0	\$0	\$6,000	\$6,000					
ANNUAL TOTALS \$4,289 \$0 \$0 \$0 \$6,000 \$8,145 \$2,145	4129942	5 CENTRAL FLORIDA COMMUTER RAIL SYSTEM	PASSENGER RAIL	\$4,289	\$0	\$0	\$0	\$0	\$2,145	\$2,145		•		
			ANNUAL TOTALS	\$4,289	\$ <u>0</u>	\$ <u>0</u>	\$ <u>0</u>	\$6,00 <u>0</u>	\$8,145	\$2,145				

All Values in Thousands of "As Programmed" Dollars

Local Funds are provided as part of total project cost.

PD&E - Project Development & Environmental PE - Preliminary Engineering;

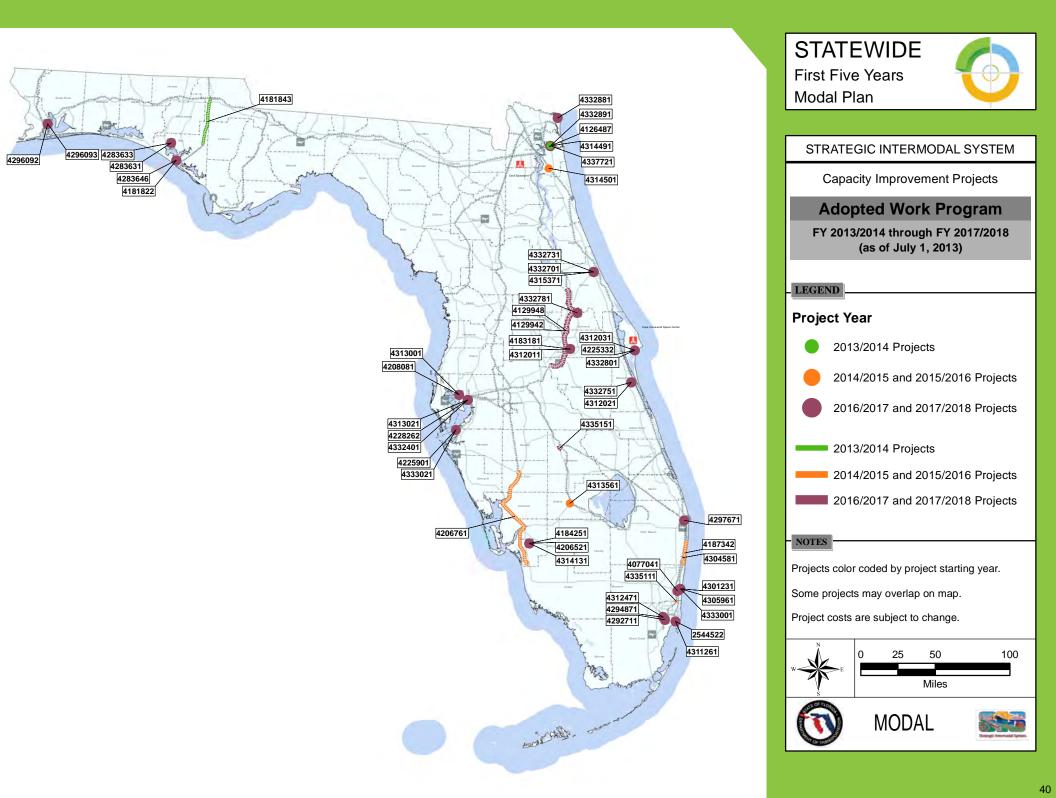
ROW - Right-of-Way; CON - Construction & Support (may include Grants

PRA	Statewide SIS Modal Plan											
MAP ID [	D FACILITY	DESCRIPTION	2014	2015	2016	2017	2018	TOTAL STATE MANAGED	LOCAL FUNDS	PD&E PE	ROW CON	GRANT
Modal	Reserve Capacity Improvements		1				1					
Statewide	9 SIS MODAL CAPACITY RESERVE (ITEMSEG #4167863, #4167864, AND #4167865)	FUNDING ACTION ANNUAL TOTALS	\$72,085 \$72,085	\$16,365 \$16,365	\$2,028 \$2,028	\$6,584 \$6,584	\$13,909 \$13,909	\$110,969 \$110,969				•

All Values in Thousands of "As Programmed" Dollars

PD&E - Project Development & Environmental; PE - Preliminary Engineering; Local Funds are provided as part of total project cost.

ROW - Right-of-Way; CON - Construction & Support (may include Grant:



This Page is intentionally left blank



State of Florida Department of Transportation Intermodal Systems Development Systems Planning Office *http://www.dot.state.fl.us/planning/systems/*